Welcome!



Sam Houston State University **2020 Campus Master Plan**

Alternatives

The following slides illustrate three alternatives that were developed for the SHSU Master Plan. Each alternative meets the future needs outlined by the Program using a unique approach to organization, density and growth. No single alternative is the "right" approach for SHSU's future. It is intended that the best ideas of each alternative will be brought forward into a preliminary plan.



in association with WHR, E&C, PCR

fitting the program

Overview:

Based on the needs outlined in the program, the future plan will need to accommodate quite a bit of growth. To accomplish this, the alternatives will explore two simple concepts: densify the campus, and expand the campus.

Options for Growth:

1. Put more in the Box

Structured parking Higher densities

2. Get a bigger box

Move something Acquire land adjacent to campus





Put More in the Box

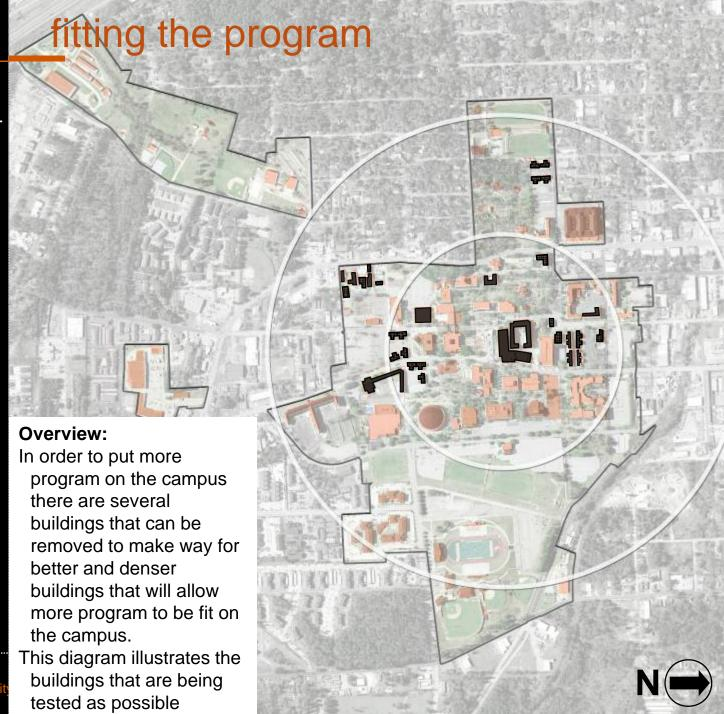
Academic Buildings

- Lowman Student Center
- Smith-Kirkley
- AB 3
- Recital Hall
- Art Complex
- Post Office
- AB 2
- Thomason
- Career Services
- Residence Life
- Roy Adams House

Residential Buildings

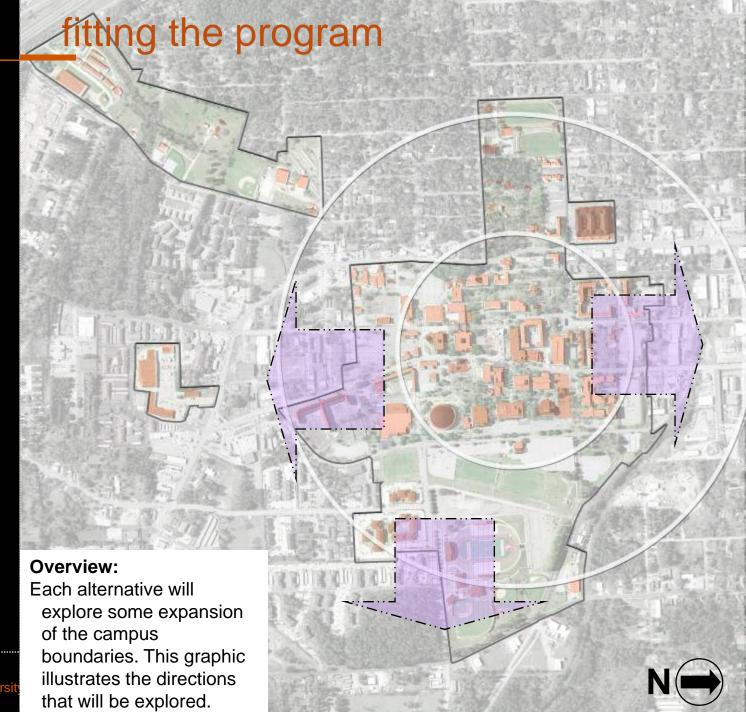
- White Hall
- Four West
- Parkhill House
- Barrett House
- Allen House
- Vick House
- Spivey House

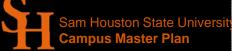




Get a Bigger Box

- Grow to the South?
- Grow to the North?
- Grow to the East?





Perspective...

Overview:

When looking at these alternatives it's important to remember the following points:

- No alternative is the "right" alternative.
- We're looking for the best ideas from of each to combine into a preliminary plan.
- We're not tearing anything down tomorrow!
- We need to know what's a good idea and what isn't.
- We're not talking about door hinges...
- We have two more visits to get it right.
 Sam Houston State University

Campus Master Plan



Hitchhikers Guide 10 the Galaxy



Process

alternatives

Overview:

Each alternative uses the same base of information to test several organizational filters. Each of the alternatives is a unique approach to organizing the campus and works on its own. The best ideas of each alternative will make up the preliminary plan.



Program

Campus

Context

Culture

Vision

Filters

Density

Boundaries


Organization

Relationships

Timing









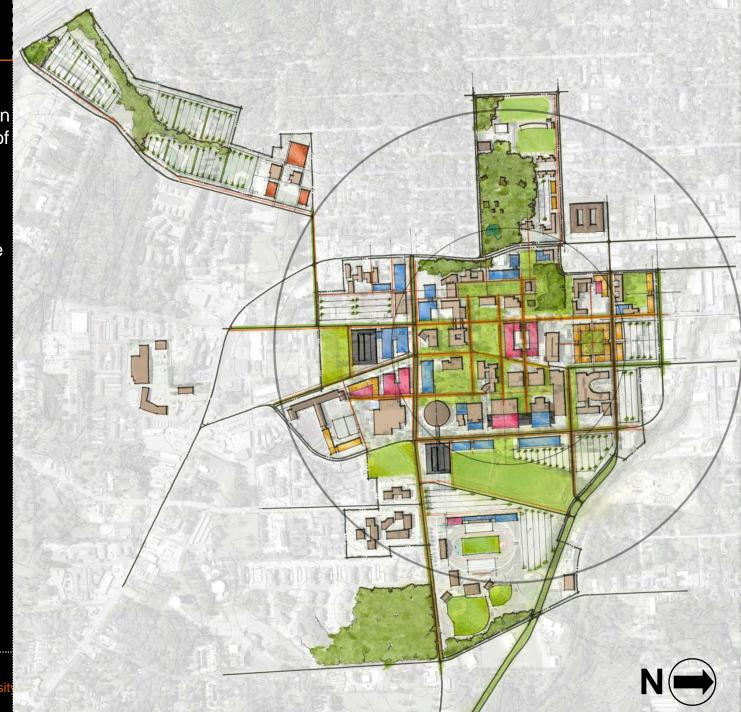


Alternative "A"

Overview:

Alternative "A" stays within the current boundaries of the campus more than the other two alternatives.

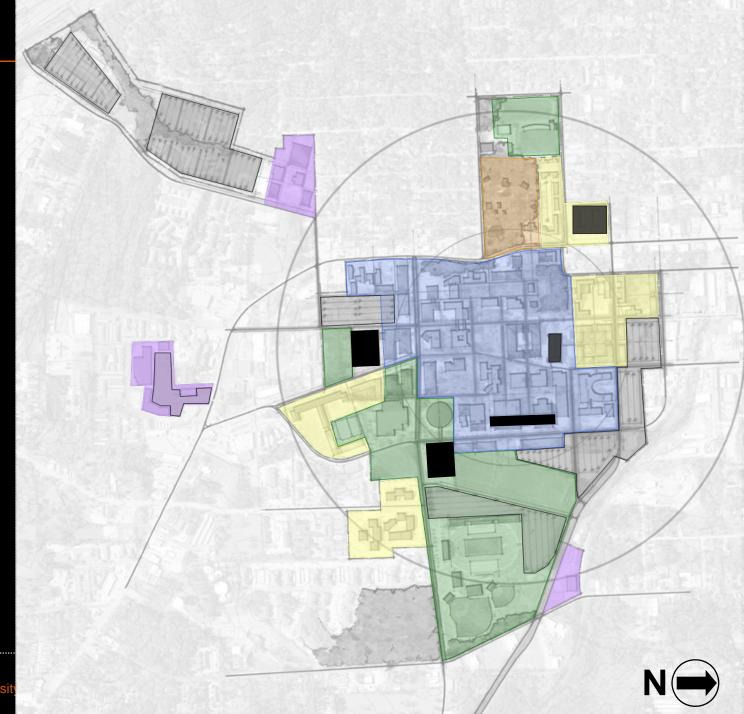
It has the most infill and redevelopment to create most dense alternative. It has three new parking garages, more than any other alternative.



Alternative "A"

Overview:

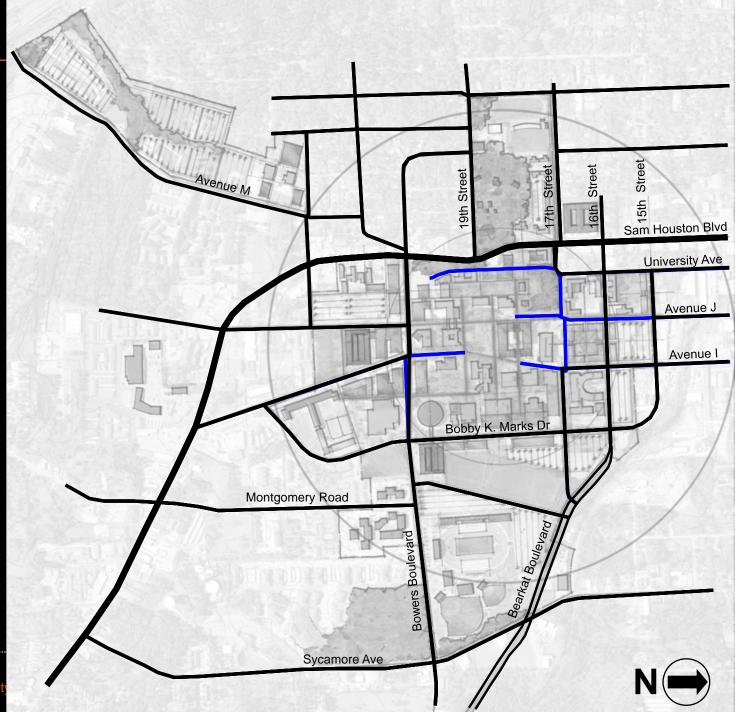
This graphic illustrates the overall land use distribution and major parking facilities proposed in the alternative.



Alternative "A"

Overview:

This graphic illustrates the proposed road network in black and the modified or removed road network in blue.





Campus Master Plan

Overview:

This is a 3D representation of the alternative looking from the south of campus north to downtown Huntsville.





This is a 3D representation of the alternative looking from downtown Huntsville to the south of campus.

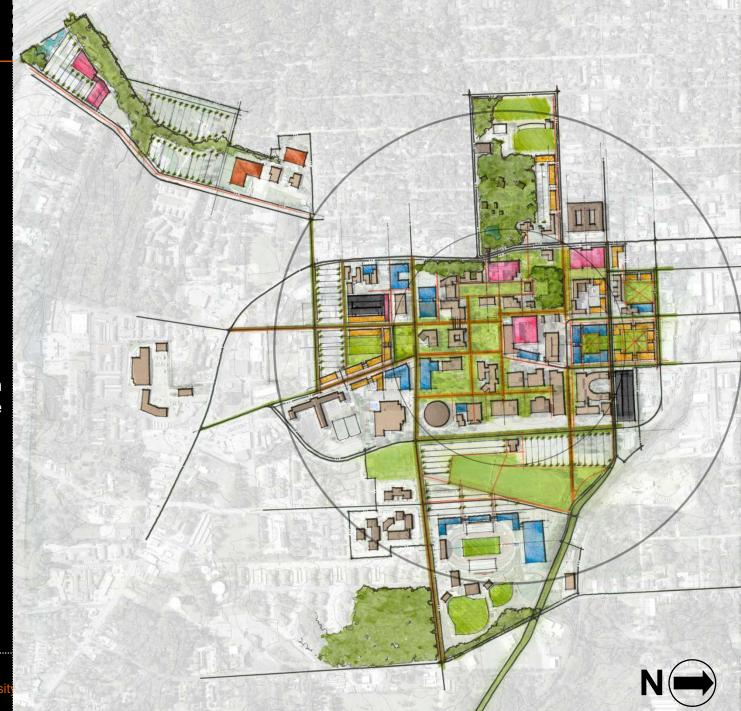
Alternative "B"

Overview:

Alternative "B" has a moderate amount of expansion compared to the other two alternatives.

It engages Sam Houston
Avenue as an
architectural edge with
several building
opportunities located
along it.

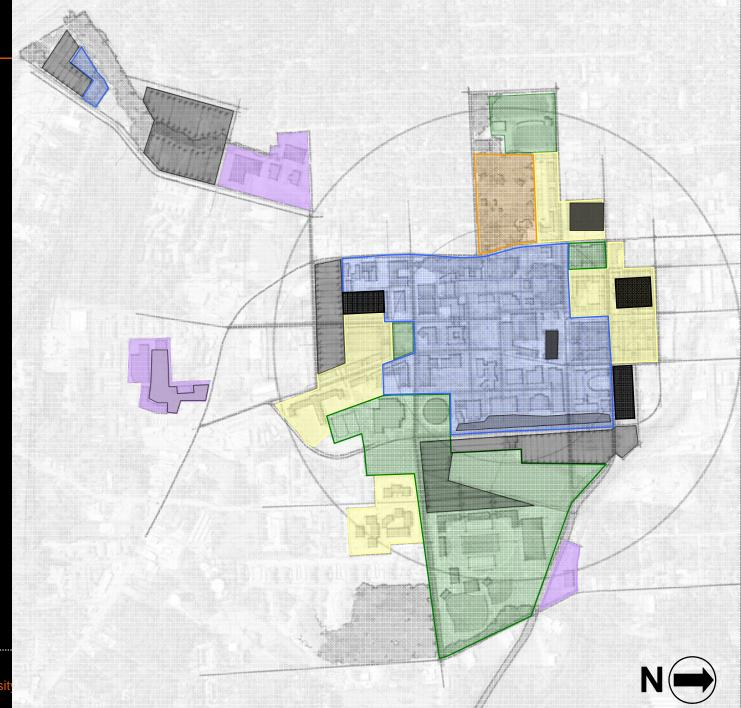
It has two new parking garages, one located on the north and south side of campus.



Alternative "B"

Overview:

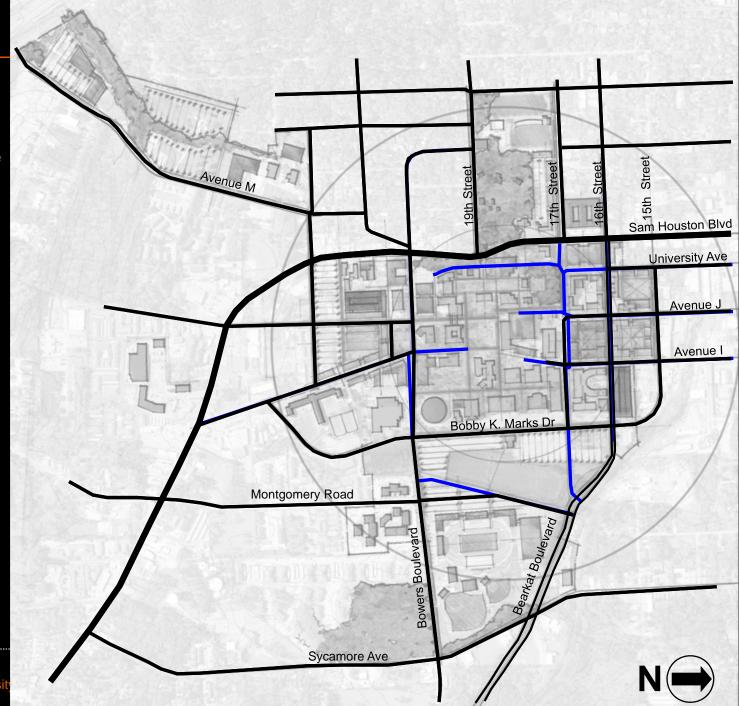
This graphic illustrates the overall land use distribution and major parking facilities proposed in the alternative.



Alternative "B"

Overview:

This graphic illustrates the proposed road network in black and the modified or removed road network in blue.





Sam Houston State Universit Campus Master Plan

Overview:

This is a 3D representation of the alternative looking from the south of campus north to downtown Huntsville.



Overvie
Sam Houston State University
Campus Master Plan
South

This is a 3D representation of the alternative looking from downtown Huntsville to the south of campus.

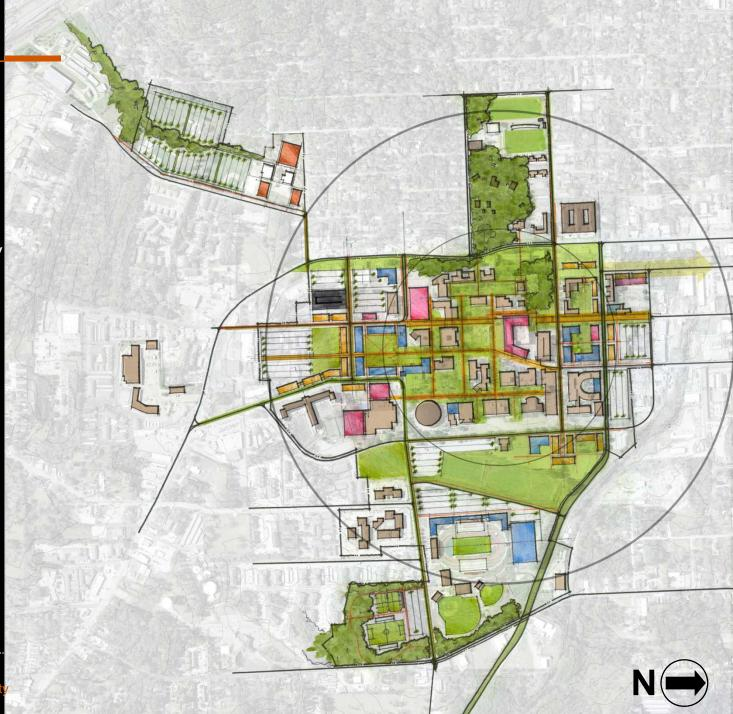
Alternative "C"

Overview:

Alternative "C" has the most expansion compared to the other two alternatives.

It engages Sam Houston
Avenue as an open
space edge which is very
different than the
expression in alternative
"B".

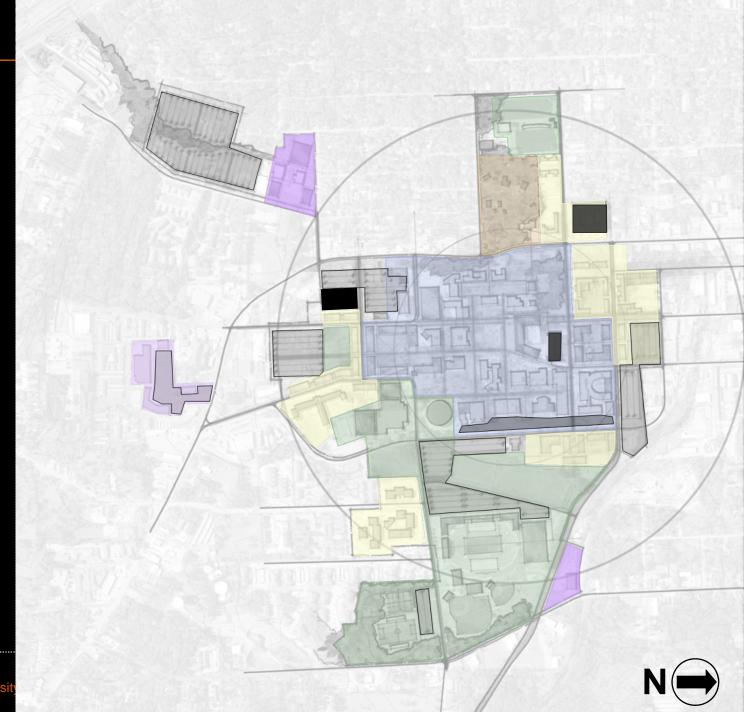
It has one new parking garage, located on the south side of campus.



Alternative "C"

Overview:

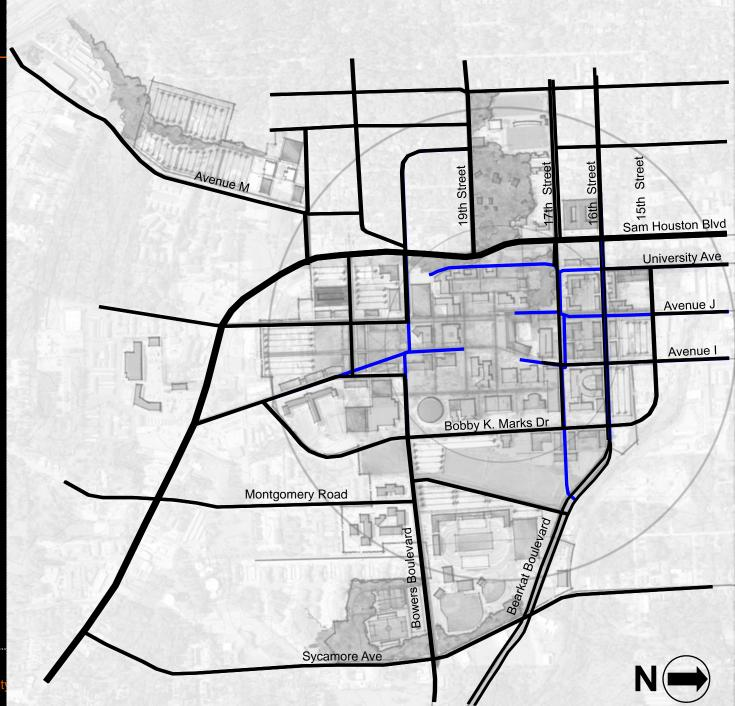
This graphic illustrates the overall land use distribution and major parking facilities proposed in the alternative.



Alternative "C"

Overview:

This graphic illustrates the proposed road network in black and the modified or removed road network in blue.





Sam Houston State Universit Campus Master Plan

This is a 3D representation of the alternative looking from the south of campus north to downtown Huntsville.



Sam Houston State Universit Campus Master Plan

Overview:

This is a 3D representation of the alternative looking from downtown Huntsville to the south of campus.